

EASTERN COUNTIES FOOTBALL LEAGUE

2022/23

Eastern Counties Football League



John Aitken Groundhoppers 2022/23

Premier Division

This is Step 5 League for the Rymans League Division One North and Evo Stick Division One Central Leagues

Brantham Athletic

Ground - Brantham Leisure Centre New Village Brantham CO11 1RZ Telephone – 01206 392506 Founded – 1887 Capacity: 1,200 (200 Seated) Team Nickname: The Blue Imps



Driving to the Ground



Take the A12 from the North to Jane Pirie and turn left into Woodgate Road at the bottom of the road with the garage in front of you take a left and follow it to the roundabout there take the second exit and at the end take a right into Cattwade and follow the road right then take the first right at the village hall and the ground is on the left.

From the South take the A12 to Flatford turn off then turn right onto the B1070 and follow it to the roundabout there take the second exit and at the end take a right into Cattwade and follow the road right then take the first right at the village hall and the ground is on the left.



Public Transport & Walking

Take the Greater Anglia train to **Manningtree Railway Station** and it's a 24 minute walk to the ground walk up the lane to the main road turn left and go up over the bridge and follow

> 24 mins

this road around the sharp curve to the right and turn right immediately before the Village Hall. Follow this road around the sharp left hand turn and the Social Club and the car park are on the right.



Admission

£7 for Adults,

£3 for concessions

 $\pounds 1$ for children or free if they come in with an Adult

Programmes

£1.50



Ground - The Unwin Ground Downham Road Ely CB6 2SH Telephone: 01353 662035 Founded – 1885 Capacity: 1,500 (110 Seated) Team Nickname: The Robins

Driving to the Ground



From the south take the M11 (A14) to Junction 37 and from the east A14 take then take a right then straight on at the first roundabout and then first exit at the next roundabout and go straight on at the next three roundabouts and continue on the A142 till Ely Station there take the first exit at the mini roundabout onto Angel Drove and straight on at the next three roundabouts and at the first exit then take the first left and follow the lane to the ground.

From the North take the A10 to the outskirts of Ely and at McDonalds take the third exit at the roundabout and the entrance to the ground is first left and follow it to the ground.



Public Transport & Walking



Take the Greater Anglia train to **Ely Railway Station** then it's a 22 minute walk to the ground. Walk up to the main road then take a left at the y junction tack a right up Back Hill then after a 100 yards take a left at Barton Square and take a right after the Prince Regent pub and walk along Silver Street then take a first left into Church Lane at the end turn right into St Marys then cross the road and take the first left into West Fen Road it later becomes Downham Road go through two roundabouts and at the Y junction take a left and walk past the tennis courts the ground is in front of you.

Admission

£7 for Adults,

£3 for concessions

 $\pounds 1$ for children or free if they come in with an Adult

Programmes

£1.50

Fakenham Town

Ground – Clipbush Park Clipbush Lane Fakenham NR21 8SW Telephone – 01328 851735 Founded – 1884 Capacity: 2,000 (100 Seated) Team Nickname: The Ghosts



Driving to the Ground



Follow A148 from Kings Lynn towards Cromer. On approaching Fakenham, you will come to a roundabout, where the A148 and the A1065 join and take the first exit, continuing on the A148, towards Cromer and continue to the next roundabout, and take the third exit into Clipbush Lane. Continue to the next roundabout, and the entrance to the ground is the first exit, and is well signposted.



2 mins

From the North take the train to Kings Lynn Railway Station then walk over to the Bus Station and take from Stop F the Lynx 49 bus to Oak Street in Fakenham wait a few minutes then take the Sanders 9 bus to the last stop at the turn then walk up to the roundabout then turn left and the ground is on the left.



6 mins

From the South take train to Norwich Railway Station then take First in Norfolk and Suffolk 5A bus to Castle Meadows cross the road and then take the First in Norfolk and Suffolk **X29 bus** to Gwyn Crescent in Fakenham from there walk up to the roundabout then walk straight up the ground is on the right at the next roundabout.

Admission

- £6 for Adults.
- £3 for concessions
- £1 for children or free if they come in with an Adult

Programmes

Hadleigh United

Ground – Millfield Ground, Tinkers Lane (Off Duke Street), Hadleigh, IP7 5NG Telephone: 01473 822165 Founded – 1892 Capacity: 3,000 (250 Seated) Team Nickname: The Brettsiders

Driving to the Ground



From the North take A10, A134, A1088 and B1115 to Hadleigh just past the George Pub then take a right into Duke Street to just before the white house there take a left for the Millford Sports ground and will take you the grounds car park where there is ample parking for the crowd

From the South Follow A12 to B1070 there take the exit towards Flatford/Raydon/Holton Saint Mary onto the B1070 to Hadleigh and just before the George Pub take a left into Duke Street to just before the white house there take a left for the Millford Sports ground and will take you the grounds car park where there is ample parking for the crowd





Train to **Ipswich Railway Station** walk out to Stop R2 and take the **Beestones 91** to Sydney Brown Court on Magdalen Road then walk to the end of the road and turn left on to Hadleigh High Street turn into Duke Street (right next to Library), continue on approx. 150

metres and take left turn into narrow lane immediately after going over small bridge, continue to end of the lane where you will find entrance to the club.



The stand

Admission

- £7 for Adults,
- £3 for concessions
- $\pounds 1$ for children or free if they come in with an Adult

Programmes

£1.50

Harleston Town

Ground – The Recreation Ground, Wilderness Lane Harleston IP20 9DD Telephone – Founded: 1885 Capacity: 1,500 (100 Seated) Pitch Size: 106 x 74 yards Team Nickname: Town



The club have covered enclosure on the ground with refreshment supplied by the local bakers but for pints try the Cherry Tree, Swan Inn and the Cardinals Hat on the London Road in the town they are only five minutes' walk away from the ground.



Driving to the Ground



From the South take the M11 and continue on the before joining the A14 and from the North take the A14 then take the Newmarket By-pass and at junction 43 then take the first left at the end of the slip road onto the A134 and follow the signs for A134 through four roundabouts and at the fifth take the first exit onto Needham Road just before the garage take a left into Wilderness Lane and the ground is 100 yards on the left at the Lesuire centre sign.

From the North East

Take the A47 to Norwich and on the Southern Bypass take the sign for A140 Ipswich and Diss and at the roundabout take the fifth exit on the A140 go straight on at the next roundabout then take a left for Seemore Green and at the end of the road take a right go through the village and follow the road left and at the Give way sign follow the road left and at the end of the road take a right the ground is on the left and the entrance to the ground is about a hundred yards on the left with a small car park.

Public Transport & Walking



Train to **Diss Railway Station** then turn right out of the station walk down to the bottom of Station Road then take a right and walk down to Shell garage and take the **Simmonds 581 bus** to Shortford Road in Harleston then walk up London Road and take the first left into Wilderness Lane and the ground is on the right after about five minutes



Train to **Norwich Railway Station** then walk over and take the **Konect 5C bus** to St Stephens Street and then wait and take the **First in Norfolk and Suffolk 38A bus** to Titlow Road and just walk back down the road for the ground which is on the right.

Admission

- £6 for Adults,
- £3 for concessions
- £1 for children or free if they come in with an Adult

Programmes

£1.00

Haverhill Rovers

Ground-The New Croft Chalkestone Way Haverhill CB9 0LD Telephone: 01440 702137 Founded – 1886 Capacity: 3,000 (200 Seated) Team Nickname: The Rovers

Driving to the Ground



From the north take the A10 to New River Bank in Littleport then take the Branch Bank and Queen Adelaide Way to Stuntney Causeway/A142 in Ely and continue to Newmarket Victoria Tower roundabout then take the third exit onto the High Street (A1304) and at the Shell Garage take a left onto Dullingham Road (B1061) and at the end turn right onto the A143 then in Haverhill take a left for Eaton Tower Park the ground is on the left about 300 yards with ample parking



The New Stand

From the South take the A12 to Chelmsford then the A130 on the Essex Regiment Way to Chatham Green Roundabout there take the third exit onto the A143 then meege onto the A120 for Stanstead Airport then after about three miles Take the B1417 exit towards B1256 for Felsted/Stebbing and at the roundabout take the third exit onto the B1417 then do a left and first right at the Palms continue to Great Barfield there at the Coop take the first right onto the B1057 and follow the signs for V1057 to Haverhill then take a left onto the A143 to the Cricket club there turn right into Manor Road and at the end take a left and first right and first left and the ground is 100 yards on the right.



Train to **Cambridge Railway Station** then take the **Stagecoach East 13 or 13A bus** to Millfied Road and Wratting Road walk down take the first right down Chalkestone Way they ground is 100 yards on the left

Admission

Programmes

£7 for Adults,

£3 for concessions

£1 for children or free if they come in with an Adult

£1.50

Histon

Ground - The Glassworld Stadium, <u>Bridge Road</u>, <u>Impington</u> CB24 9BH Main Telephone No: 01223 237373 Fax No: 01223 237495 Founded: 1904 (Histon Institute FC) Capacity: 4,300 (1,700 Seated) Team Nickname: The Stutes

Ground Guide

The ground has a capacity of 4,300 with the ground having seating for 430 in the main stand and has three modern covered enclosures running round the ground which brings the seating up to 1,750 and has a good club shop with friendly staff.

Driving to the Ground



From the M11 (Northbound/Southbound) Junction 14, take the A14 eastbound signed towards Newmarket. Take the first exit off the A14 and at the roundabout, take the first exit onto the B1049. Go straight over the traffic lights, past the Holiday Inn Hotel (on your right) and the entrance to the club is half a mile on your right.



Public Transport & Walking







 \rightarrow 4 mins

Train to Cambridge Station walk over to Stop 9 outside the Station and take the **Stagecoach East Busway A bus** to the Railway Vue Pub across from the old Histon Railway Station then it's a short walk along New Road to the ground.



You can take the **Stagecoach East Citi 3 bus** from Stop 6 to Christ College then take the **Stagecoach East Citi 8 bus** to Pepys Terrace on Cambridge Road from outside the railway station and its 7 minutes' walk by walking back then take a right before the Station Inn pub and at the top take a right at the hospital and the ground is on the left after 50 yards.



The stand

Admission

Adults £10 Over 65's/Students £7 Under 16's £4

Programme

£2.00

Ipswich Wanderers

Ground - SEH Sports Ground Humber Doucy Lane Ipswich IP4 3NR Telephone - : 01473 728581 Founded – 1980 Capacity: 2,000 (60 Seated) Team Nickname: The Wanderers



Driving to the Ground




From the North take the A14 to junction 53 and at the roundabout take the first exit onto Bury Road and go straight on at the next roundabout where it becomes Norwich Road and follow it till you reach the roundabout just after Nissan Ipswich take the first exit and go straight on at the next three roundabouts and at the fourth roundabout take the first exit into Rushmere Road and at the next roundabout take the third exit and the entrance is on the left after 100 yards.

From the South take the A12 to the A14 roundabout take the third exit at the roundabout onto the A1214 then go straight on at the next roundabout and at Yarmouth Road crossroads take a left and follow the signs for A1214 through at the next three roundabouts and at the fourth roundabout take the first exit into Rushmere Road and at the next roundabout take the third exit and the entrance is on the left after 100 yards.

Public Transport & Walking



Train to **Ipswich Railway Station** then walk two minutes to Station Bridge on Ranelagh Road and take the **First in Suffolk & Norfolk 66 bus** to outside the Hospital on Woodbridge Road walk straight on at the next roundabout then take the first left then first left into Humber Doucy Lane the ground is up a track on the right off the lane.



Admission

£6 for Adults,

£3 for concessions

£1 for children or free if they come in with an Adult

Programmes

£1.50

Kirkley & Pakefield

Ground - Walmer Road, Kirkley, NR33 7LE Telephone – 01502 513549 Founded – 1975 Merged in 2007 with Pakefield FC) Capacity: 2,000 (150 Seated) Team Nickname: The Royals



Driving to the Ground



From the South take the A12 to outside Ipswich there take the A14 by take the third exit at the roundabout and at junction 58 take the slip road for Lowestoft and the A12/A1156 and take the first exit at the roundabout onto the A12 and take this to the Bloodmor roundabout in Pakefield then take the second left after the Coop into Walmer Road till you get to the cricket ground then take a left for the football ground it is on the left where there is ample parking.

From the North take the A47 past Norwich and then take the slip road for Lowestoft A143 till St Mary's roundabout Gillingham there take the second exit onto the A146 till the Crown roundabout as you enter Carlton Colville take the fourth exit and then first exit at the next roundabout onto the A1145 at the fire roundabout take the third exit past the fire station onto Stadbrooke Road and at just past Mr Chips takea left and then first right into Walmer Road till you get to the cricket ground then take a left for the football ground it is on the left where there is ample parking.



Train to Lowestoft Railway Station then walk out of the station onto Denmark Road turn left onto London Road and walk 300 yards and take the first left after Thomas Cook into Gordon Street and walk 200 yards to the Bus Station Stance 2 and take the **First in Suffolk & Norfolk 99** to the Carlton on Carlton Road turn right down The Avenue then take the first left left down Acton Road and then turn right into Walmer Road then walk up to the end of the cricket ground then take a left and walk up the lane and the ground is in front of you

The bus is back at 17.14 from The Avenue to Lowestoft Railway Station



Admission

£6 for Adults,

£3 for concessions

£1 for children or free if they come in with an Adult

Programmes

£1.50

Lakenheath

Ground – The Pit, Back Street, off Wings Road, Lakenheath, IP27 9HN Telephone - 01473 728581 Founded – 1945 Capacity: 1,000 (160 Seated) Team Nickname: The Heath

Driving to the Ground



From the South take the A11 to Midenhall five ways roundabout there take the second exit onto the A1065 then after a mile take a left onto the B1112 for Lakenheath go straight on at the roundabout and at the Post Office take a right into Wings Road then take a right and then first left and follow the path right up to the Indoor bowling club where you park.



From the North take the A14 till it becomes the M11 then take the left lane and follow the signs for the A14 and at Junction 38 take the A11 Newmarket By-pass and join the A11 till Midenhall five ways roundabout there take the second exit onto the A1065 then after a mile take a left onto the B1112 for Lakenheath go straight on at the roundabout and at the Post Office take a right into Wings Road then take a right and then first left and follow the path right up to the Indoor bowling club where you park.



Train to **Thetford Railway Station** then walk to the top of Station road and then take a right cross the road and take the **Coach Services 201 Bus** to opposite the Post Office on High Street then first left then first right into Back Street then first left at the Scout Hall and then right and at the top is the ground.

Admission

£6 for Adults, £3 for concessions

 $\pounds 1$ for children or free if they come in with an Adult

Programmes

£1.50

Long Melford

Ground - Stoneylands Stadium, New Road, Long Melford, CO10 9JY Telephone - 01787 312187 Founded – 2004

Capacity: 4,000 (610 Seated) Team Nickname: The Villagers

Driving to the Ground



From the South take the A12 to junction 25 then take the second exit at the roundabout onto the North Road in Marks Tey and at the end take a left onto the A1124 and follow this road to Sudbury then go straight on at kings roundabout onto Kings Street then take a right onto the A131 for Bury St. Edmunds then at Ballycombe roundabout take the first exit onto the B1064 and follow it to Long Melford and park at the Saddlery on Little St Marys then walk up and turn left into Liston Lane turn right and New Road will be straight ahead of you. Stoneylands can then be found on your right.



From the North take the A10 to Tottenhill roundabout then take the first exit onto the A134 then at Wittington roundabout take the second exit take the B1112 to Brandon then take a right onto the A1065 then do a left and right and continue on this road for about 25 miles then join the A134 at the roundabout and take the sign for Bury St Edmunds and then continue and then merge onto the A14 then take the A134 slip road for Bury St Edmunds and at the roundabout take the third exit and second at the next roundabout onto the A134 and continue for just over 10 miles then take the sign for Clare A1092 and follow it to Long Melford and park at the Saddlery on Little St Marys then walk up and turn left into Liston Lane turn right and New Road will be straight ahead of you. Stoneylands can then be found on your right.



\rightarrow 6 mins

Train to **Sudbury Railway Station** and then take the **Chambers bus 753** from Stand F or **Beestons 236** from Stand 2 in the Bus Station which is a two minute walk from the station every 30 mins or more frequently. The ground is (Signposted 'Sports Ground) from the main

street (Little St. Marys/Hall Street) at the southern end of Long Melford. Take either Liston Lane or St Catherine's Road (on left if approaching from Sudbury - or right if approaching from Bury St. Edmunds station HC Chalmers bus 753 direction.

At the bottom of either of these roads turn right and New Road will be straight ahead of you. Stoneylands can then be found on your right.

Admission

- £5 for Adults,
- £2 for concessions
- $\pounds 1$ for children or free if they come in with an Adult

£1.50

Mildenhall Town

Programmes

Ground - Recreation Way Mildenhall IP28 7HG Telephone: 01638 713449 Founded: 1898 Nickname: The Hall Capacity: 2,000 (100 Seated)

Driving to the Ground



Take the M1/A1take the slip road for Huntingdon and the A14 and leave at Junction 14 and at the roundabout take the third exit and at the next take the first exit and then the second exit at the next onto the A1198 and then at the next take the first exit onto the A428 and join the A14 Newmarket By-pass and at the roundabout take the first exit for Bury St Edmunds and go straight on at the next roundabout and continue to the war memorial and take the left fork for the bus station then take the second right into Recreation Way the ground is at the end it's a straight walk down.



Take the M11 to Bury St Edmunds by take the slip road for Newmarket A11 then onto the A14 Newmarket By-pass and at the roundabout take the first exit for Bury St Edmunds and go straight on at the next roundabout and continue to the war memorial and take the left fork for the bus station then take the second right into Recreation Way the ground is at the end it's a straight walk down.



Public Transport & Walking



Train to Bury St Edmunds walk across the road and take the Mulleys Bus 355 or Stephensons in Essex 16 to Mildenhall Bus Station in King Street come out of the stance and take a left and walk down Recreation Way the ground is at the end it's a straight walk down.

Admission

£7 for Adults,

£3 for concessions

£1 for children or free if they come in with an Adult

Programmes

£1.50

Mulbarton Wanderers

Ground - Mulberry Common Mulbarton Norwich NR14 8AE Telephone: 07738 668407 Founded – 1994 Capacity: 2,000 (60 Seated) Team Nickname: The Wanderers



Driving to the Ground

From the South take the A11 to just outside Norwich take the exit for Mulbarton third exit at the first roundabout then second exit at the next roundabout and at the end of the road take a left and continue to the village there at the Day Nursery take a right and the entrance to the ground is on the left with plenty of parking.

From the North take the A14 till it becomes the M11 then take the left lane and follow the signs for the A14 and at Junction 38 take the A11 Newmarket By-pass and join the A11 till to just outside Norwich take the exit for Mulbarton third exit at the first roundabout then second exit at the next roundabout and at the end of the road take a left and continue to the village there at the Day Nursery take a right and the entrance to the ground is on the left with plenty of parking.





mins

Train to **Norwich Railway Station** then walk up to Stop De outside the Station then take the **First in Norfolk and Suffolk 5 Bus** to St Stephens Square interchange then take the **First in Norfolk and Suffolk 37 Bus** to the Rectory in the village and walk back with the ground is 25 yards on the right

Admission

- £5 for Adults,
- £2 for concessions
- $\pounds 1$ for children or free if they come in with an Adult

Programmes

£1.00

Newmarket Town

Ground - Cricket Field Road Newmarket CB8 8BG Telephone: 01638 663637 Founded – 1877 Capacity: 2,700 (150 Seated) Team Nickname: The Jockeys



The new pitch and pavilion

Driving to the Ground



From the north take the A10 to New River Bank in Littleport then take the Branch Bank and Queen Adelaide Way to Stuntney Causeway/A142 in Ely and continue to Newmarket Victoria Tower roundabout there take the second exit and take it to the New Wellington Pub there take a right onto New Cheveley Rd/B1103 then second right into New Cricket Road and the ground is on the left.

From the South Take the M11 then A11 to just outside Newmarket and then take the slip road for the A1304 and go straight on at the Hospital roundabout continue up the High Street and then take a right just past Tattersalls for Ashley A134 and continue up the Avenue and after 600 yards turn left into New Cricket Road and the ground is on the left.

Public Transport & Walking



Train to **Newmarket Railway Station** then walk along green Road to the end then take a right walk over the railway bridge then follow the road round then take the first left into Cricket Field Road the ground is 20 yards on the left.

Admission

£7 for Adults,

- £3 for concessions
- $\ensuremath{\mathfrak{L}1}$ for children or free if they come in with an Adult

Programmes

£1.50



Ground - Plantation Park Blofield Norwich NR13 4PL Telephone: 01603 716963 Founded: 1903 Nickname: The Planters Capacity: 2,000 (100 Seated)

Driving to the Ground



Take the M25 to Junction 28 then at the roundabout take the third exit onto the A12 and then at Chelmsford take the bypass and then re-join the A12 and take it to Ipswich then join the A14 and take it to Needham Market and then take third exit at the roundabout and join the A140.



Go straight on at the next four roundabouts and then at the fifth take the fourth exit onto the A47 and go straight on at the next roundabout and then take the Blonfield exit and then into Shack Lane and then first right into Woodbastick Road than first left into Plantation Road and the entrance to the ground is on the right with some car parking behind the enclosure



Take the A1 to Little Stuckley junction and then take the A14 and before it joins the M11 take the fork for the A14 and leave at Junction 14 and take the Cambridge By-pass A11 and at Cambridge West Roundabout take the third exit onto the London Road and straight on at the next roundabout to take the Thetford By-pass and straight on at the next four roundabouts and at the fifth roundabout then take the fifth exit onto the A47 and go straight on at the next roundabout and then take the Blonfield exit and then into Shack Lane and then first right into Woodbastick Road than first left into Plantation Road and the entrance to the ground is on the right with some car parking behind the enclosure.



New dressing rooms

Public Transport & Walking



Train to **Norwich Railway Station** then walk over to Thorpe Road and take the **First Bus Norfolk and Suffolk 15 bus** to the surgery in Blofield and walk up the road cross the bridge and the entrance is on the right and its a few yards from the ground.

Admission

- £8 for Adults,
- £5 for concessions
- £1 for children or free if they come in with an Adult

Programmes

£1.00

Sheringham

Ground – Weybourne Road Ground Weybourne Road, Sheringham, NR26 8RF **Telephone**:

Founded – 1878 Capacity: 2,000 (100 Seated) Team Nickname: Shannocks

Driving to the Ground



South

Take the M11 to Great Chesterford Junction and then take the left lane onto the A11for Newmarket and then merge onto the A14 Newmarket By Pass then take the sign for the A11 so take the left lane then at the roundabout take the third exit onto the London Road then go straight on at the next two roundabouts then take the first exit at the next onto the A134.



Then take the third exit at the Swaffam roundabout then at the mini roundabout take the second exit then go straight at the next roundabout and then first exit on the next roundabout onto the A148. Then go straight at the next roundabout then take a left at Wells services and after 700 yards take a left then first right onto Weybourne Road and at the bottom of the road take a right down to the Leisure Centre the ground is at the back



North

Take the A47 to Kings Lynn then take the A148 then take a left at Wells services and after 700 yards take a left then first right onto Weybourne Road and at the bottom of the road take a right down to the Leisure Centre the ground is at the back



Public Transport & Walking

Train to Sheringham Railway Station then take a left and walk up to Indian Quisene and take a right and walk up to the leisure Centre on the left and to the left of the leisure centre is a path up to the tennis courts and the football ground.

Admission

£6 for Adults,

£2 for concessions

£1 for children or free if they come in with an Adult

Programmes

£1.50

Soham Town Rangers

Ground - Julius Martin Lane Soham Ely Cambridgeshire CB7 5EQ Telephone: 01353 720732 Nickname: The Greens Founded: 1947 Ground Capacity: 2,000 (250 Seated)

Driving to the Ground

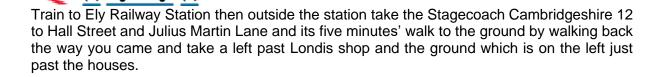


Take the A1 to junction 14 at the Huntingdon Rd/A14 (signs for Cambridge/ A1307/ A10/ Ely/ Felixstowe/ Harwich) by keeping on the left lane join the A14 just before Cambridge (Signposted Felixstowe/Harwich/Newmarket) and continue on the A14 to Junction 37, take the A142 exit to Ely keep in the left hand lane and take the A142 onto the Soham By-pass and at the sign for the Town Centre take a left and follow the road to the end. Then take a right into Hall Street and follow the road round to the Post Office (on the right) there take a left into Julius Martin Lane and the ground is on the left just past the houses



Take the M11 to Great Chesterford and follow the A11 road for the next eleven miles till it merges with the A14 then follow the above directions

Public Transport & Walking





The bus is every hour from Ely the last one for the game is 1.58 and the bus back is on Hall Street opposite where you got off and 19 minutes past the hour to Ely.

Admission

Adults £10 OAP's/Students £6 Under 16's £2

Programme

£2.00

Thetford Town

Ground - Mundford Road Thetford IP24 1NB Telephone: 01842 766120 Founded – 1883 Capacity: 2,000 (110 Seated) Team Nickname: The Brecklander

Driving to the Ground



From the North take the A1 to Huntingdon and then join the A14 and as it becomes the M11 take the slip road for Cambridge take this road to outside Newmarket then take the A11 for Norwich and at the five ways roundabout take the third exit to keep on the A11 go straight on at the next two roundabouts and at the third take the third exit the ground is on the left after about a mile. From the South take the A11 to Thetford roundabout then take the third exit at the roundabout the ground is on the left after about a mile.



Public Transport & Walking



\rightarrow 5 mins

Train to **Thetford Railway Station** and then a 5 minutes' walk to the ground walk up Station Lane and then take a right into Mundford Road the ground is 50 yards down on the left behind the trees.

Admission

£6 for Adults,

£3 for concessions

£1 for children or free if they come in with an Adult

Programmes

£1.50

Walsham-le-Willows

Ground - The Meadow, Summer Road Walsham Le Willows, IP31 3AH Telephone: 01359 259298 Founded – 1890 Capacity: 2,000 (1000 Seated) Team Nickname: The Willows



Driving to the Ground



From the South and North take the M11 and then join the A11 slip road for Norwich then join the A14 at Newmarket then at junction 43 take the sign for A134 Bury St Edmunds take the first exit at the roundabout and then third at the next and take the third exit at the next two roundabouts onto Walsham Road which then becomes Ixworth Road and as you enter the village at the blue boar crossroads take a right into Summer Road the ground is on the left after 400 yards.



Simmonds 304 bus to Stanton Memorial and then take the Simmonds 338 bus to the Six Bells Pub on The Street walk a few yards cross the road and take a slight right and walk up Summer Road the ground is on the left and is the cricket ground in the summer.

Admission

- £7 for Adults,
- £3 for concessions
- $\pounds 1$ for children or free if they come in with an Adult

Programmes

£1.50

Whitton United

Ground - King George V Playing Field, Old Norwich Road, Ipswich, IP1 6LE **Telephone** – 01473 464030

Founded – 1926 Capacity: 1,100 (60 Seated) Team Nickname: The Greens

Driving to the Ground



From the South and North take the M11 to Stanstead Airport then take the sign for the A120 and take it to Marks Tey and the join the A12 then merge onto the A14 and at junction 53 leave for Ipswich and go straight on at the roundabout onto Bury Road then go straight on at the next you will pass the ground and then take a left into Old Norwich Road and the entrance to the ground is a hundred yards on the left and there is plenty of parking.



Public Transport & Walking



Train to **Ipswich Railway Station** then walk out of the station and across the road and take the **Ipswich 13 Bus** to the Bus station and walk over to Stand M and take the **Ipswich Bus 8** to Shakespeare Road then walk a few yards and take the path on the left to Old Norwich Road and at the end of the path take a left cross the road and the ground is on the right after 200 yards.

Admission

£5 for Adults,

- £3 for concessions
- $\pounds 1$ for children or free if they come in with an Adult

£1.50

Programmes

Woodbridge Town

Ground - Notcutts Park, Fynn Road, Woodbridge, IP12 4DA Telephone - 01394 385308 Founded – 2004 Capacity: 3,000 (60 Seated) Team Nickname: The Woodpeckers

Driving to the Ground



From the South and North take the M11 to Stanstead Airport then take the sign for the A120 and take it to Marks Tey and the join the A12 then merge onto the A14 and take it to junction 58 and take the slip road for Lowestoft A1156.



Tehn take the first exit at the roundabout onto the A12 follow the signs for the A12 through four roundabouts and at the fifth take the second exit onto Woodbridge Road and then go straight on at the mini roundabout and at the Duke of York pub take a left then then first left then first left into Fynn road and the ground is at the bottom of the road.

Public Transport & Walking







Take the train to **Ipswich Railway Station** then walk out and across the Road crosss the bridge take the first left and opposite take the **Ipswich 800 Bus** to the Duke of York pub in Woodbridge and take a left into Seckford Hall Road. Turn left into Fynn Road (there is a small sign pointing to Woodbridge FC at this junction). Follow the road and Notcutts Park is at the end.



Take the train to **Woodbridge Railway Station** then walk out to Station Road and turn left and walk up to the Duke of York pub in Woodbridge and take a left into Seckford Hall Road. Turn left into Fynn Road (there is a small sign pointing to Woodbridge FC at this junction). Follow the road and Notcutts Park is at the end.

Admission

Programmes

£5 for Adults,

£1.50

- £2 for concessions
- £1 for children or free if they come in with an Adult



Division One North

Promotion to Eastern Counties Premier Division

Cornard United

Ground – Blackhouse Lane Great Cornard CO10 0NL Telephone: 01206 791888 Founded – 1964 Capacity: 2,000 (250 Seated) Team Nickname: The Ards

Driving Directions



Take the M11 to Junction 8, take the A120 exit to Stansted Airport/ Colchester/ Bishop Stortford (First exit from the North or third exit from the South) then at the next roundabout take the third exit Colchester/ A120 then go through one roundabout and at Braintree take the third exit at the roundabout onto the A120 and travel to just after Coggeshall take a left for Earls Colne/ B1024 then at the roundabout take the second exit onto Upper Holt then cross over the river bridge and take the second left into Burgess Road and follow this road to Bures Railway Station.

There turn right into Station Road. Follow the road past the The Bures Swan pub and at the T Junction turn left and follow it to the Church left follow the road left into church Square and continue up this road for just under 4 miles then take a right into Blackhorse Lane the ground is on the left about 400yards with parking as the lane is very narrow.





Train to Colchester Railway Station then take the H.C. Chambers & Son 754 bus from Stance E to Wyatts Road Great Conrad then a seven minute walk to the ground you walk for about 200 yards then turn right down Blackhorse Lane the ground is on the right. bus back from Wyatts Lane at 17.30hrs.

Admission

£5 for Adults,

£2 for concessions

 $\pounds 1$ for children or free if they come in with an Adult

Programmes

£1.50

Debenham Leisure Centre

Ground - Debenham Leisure Centre, Gracechurch Road, Debenham IP14 6BL Telephone: 01728 861101 Founded – 1991 (Debnham Angels FC) Capacity: 1,000 (60 Seated)

Team Nickname: The Hornets



Driving to the Ground



Follow the A140 south towards Ipswich for approximately 4 miles before the A14 junction turn left towards Mickfield and follow the road into Debenham turning left into Gracechurch Street with the Leisure Centre is approx. 1 mile on the right hand side.

Alternatively follow the A12 south towards Ipswich and turn off onto the A1120 at Yoxford. Then follow the A1120 for about 10 miles before turning right onto the B1077 into Debenham and follow the road through the village and Gracechurch Street is to the left and the ground is one mile, on the left hand side.



Follow the A12 north towards Ipswich then follow the A14 westward towards Bury St Edmunds till junction 51 onto the A140 signposted towards Norwich. After approx 4 miles turn right towards Mickfield and follow the road into Debenham turning left into Gracechurch Street. Debenham Leisure Centre is approx 1 mile on the right hand side.



Train to **Ipswich Railway Station** then walk over the road and take the **Beestons 91 bus** to the Old Cattle Market Bus Station to Stand F and from Stop K take the **Galloway Bus 116 bus** to Henry Street then walk down to Debenham High School in Gracechurch Road and a three minute walk to the ground.

Admission

£5 for Adults,

- £2 for concessions
- £1 for children or free if they come in with an Adult

Programmes

Diss Town

Ground - Brewers Green Lane, Diss, IP22 4QP Telephone – 01379 651223 Founded – 1888 Capacity: 3,000 (200 Seated) Team Nickname: The Tangerines

Driving to the Ground



From the South take the M11 and continue on the before joining the A14 and from the North take the A14 then take the Newmarket By-pass and join the A11 at junction 38 and keep on the A11 till Five ways roundabout then take the third exit and take the London Road and go straight on at the next two roundabouts then at the third take the third exit onto Munford Road A1066 straight on at the first roundabout and at the second roundabout take the first exit then take the first left after passing Roydon Village Hall into Old High Road then take second left into Brewers Lane and the ground is 100 yards on the right.



Public Transport & Walking



Train to **Diss Railway Station** then walk up to the main road turn right at the petrol station and walk up past Tesco on your left You need to continue on the Victoria (A1066), as you exit Diss, before turning right into Croft Lane about 50 yards after the roundabout. Continue to the T junction at the end of Croft Lane, and turn left into Roydon Road. Continue along Roydon Road, and Brewers Green Lane is the second turning on the right. Continue along Brewers Green lane for approx. 200 yards, and the ground is on the right hand side. This takes 20 minutes to walk



Admission

- £7 for Adults,
- £3 for concessions
- £1 for children or free if they come in with an Adult

Programmes

£1.50

Downham Town

Ground - Memorial Playing Field Lynn Road Downham Market PE38 9QE Telephone – 01366 383649 Founded – 1881 Capacity: 1,500 (110 Seated) Team Nickname: The Town

Driving to the Ground



From the South take the M11 and continue on the before joining the A14 and from the North take the A14 then take the Newmarket By-pass and leave at junction 37 for Ely and take a left onto the A142 and follow the A142 through five roundabouts and take a left before you get into Ely onto Queen Adelaide Road beside the Ouse River and at the end take a right and

then a left then at the roundabout take the second exit and join the A10 at the next roundabout take the first exit onto A1122 then take the first right into London Road and the Memorial ground is on the left after just over a mile with ample parking.



The Stand

Public Transport & Walking



Train to **Downham Market Rail Station** then it's a 23 minute walk to the ground. Come out of the main entrance and walk straight up Bridge Street then at the t-Junction turn left into High Street then walk straight on at the roundabout then carry on to the end of the High street then take a left into Lynn Road and the ground is 400 yards on the left at the back of the Cricket Ground so just walk up the lane at the side of the cricket ground.

Admission

£4 for Adults,

£2 for concessions

 $\pounds 1$ for children or free if they come in with an Adult

Programmes

£1.00

FC Parsons Drove

Ground: Main Road, Parson Drove, Wisbech, PE13 4LA Telephone – 07947 149310 Founded – 1921 Capacity: 2,000 (100 Seated) Team Nickname: Drove

Driving to the Ground



Take the M1 (A1) from the south and north to Peterborough Services and from the North its second exit and from the south it's the fourth exit on to Felton Parkway and at junction 3a take the signs for A605 and at the roundabout take the fourth exit and first exit at the next roundabout.

At the next roundabout go straight on, the next second exit onto Toll Road then at Whittlesey cross roundabout take the first exit and then take the third on the right into Bassenhally Road the road soon becomes Drybread Road and at the end of the houses on the right takea right up the lane to the ground.





\rightarrow 8 mins

Take the train to Peterborough Railway Station walk to the bus stop and take B Ecel bus to Wisbech horse fair bus station then take the Stagecoach East 46 bus to the Swan Inn on the bank in Parsons Drove then walk up Main Road to the village Hall and the ground is at the back of the village hall.

Admission

- £5 for Adults,
- £2 for concessions
- $\pounds 1$ for children or free if they come in with an Adult

Programmes

£1.50

Framlingham Town

Ground – Badingham Road, Framlingham, Woodbridge, IP13 9HS Telephone - 01728 724038 Founded – 1887 Capacity: 1,000 (60 Seated) Team Nickname: The Castlemen



Driving to the Ground



Take the A12 from South and take the exit for B1078 and take a left or form North take a right at the end of the slip road and go straight on at the first roundabout onto the B1116 till you get to Framlington then take a right onto Fairfield Road at the end take a right into Fore Street for 400 yards the entrance to the Sports ground is on the right and there is a small parking area.



The new Stand



\rightarrow 11 mins

Train to **Ipswich Railway Station** then come out of the main entrance and cross the road and at Station Bridge take the **Ipswich 4 Bus** to the Cattle Market Stop f and then take the **Galloway European 119 Bus** for Framlingham from Stop Land alight at outside Simpsons in Bridge Street then walk straight to the bottom of Market hill then take a left into Church Street and then second right into Castle Street and at the bottom take a left and at the Scout hall, then take the path when then goes left for the football club.

Admission

£5 for Adults,

- £2 for concessions
- £1 for children or free if they come in with an Adult

Programmes

£1.50

Great Yarmouth Town

Ground - The Wellesley Sandown Road Great Yarmouth NR30 1EY Telephone: 01493 855443 Founded – 1897 Capacity: 4,000 (500 Seated) Team Nickname: The Bloaters

Driving to the Ground



From the North take the A47 to Great Yarmouth and then at the Bure roundabout go straight on and join the A149 and straight on the next roundabout into Fullers Hill then take the first left into Northgate Road then at the mini roundabout then take the second exit into Kitchener's Road the ground is 200 yards on the right



From the South take the A12, A14 to junction 51 and take the A140 to Norwich and then join the A47 and follow the signs for Great Yarmouth and follow the directions for the North.



Public Transport & Walking

Train to **Great Yarmouth Railway Station** walk out up to the main road then take a right then take a left at the roundabout onto North Quay walk up to the White Swan and cross the road and take a right walk down Rampant Road and walk to the end then take a left into Northgate walk up to the Coach & Horses and at the roundabout take a right into Kitchener Road then just before Willow Tree Lodge take a left and follow the road round to the ground this takes around 18 minutes



Admission

£5 for Adults, £2 for concessions

£1 for children or free if they come in with an Adult

Programmes

Harwich & Parkeston

Ground - The Royal Oak Ground Main Road, Dovercourt Harwich CO12 4AA Telephone - 01255 503643 Founded – 1877 Capacity: 2,000 (400 Seated) Team Nickname: The Shrimpers



Driving to the Ground



From the South and North take the M11 to Stanstead Airport then keep in the left hand two lanes and join the A120 and follow the signs for the A120 through a number o roundabouts then at Mark Tey join the A12 then after a few miles take the A120 sign for Harwich and at Dovercourt roundabout Harwich take the fourth exit and at the Hospital roundabout take the first exit and the ground is opposite Asda on the Main Road



Public Transport & Walking



$\rightarrow 6 \text{ mins}$

Train to **Dovercourt Railway Station** then come out of the main entrance and walk down the Kingsway till you get to Lloyds Bank there turn left and walk down Main Street till you get to Asda the ground is opposite the supermarket there is a lane which will lead you to the ground on the left.

Admission

£5 for Adults,

£2 for concessions

£1 for children or free if they come in with an Adult

Programmes

£1.50

Haverhill Borough

Ground -The New Croft Chalkestone Way Haverhill CB9 0LD Telephone: 01440 702137 Founded – 2011 Capacity: 1,000 (60 Seated) Team Nickname: The Burgh

Driving to the Ground



From the north take A10 to New Riverbank in Littleport then take the Branch Bank and Queen Adelaide Way to Stuntney Causeway/A142 in Ely and continue to Newmarket Victoria Tower roundabout then take the third exit onto the High Street (A1304) and at the Shell Garage take

a left onto Dullingham Road (B1061) and at the end turn right onto the A143 then in Haverhill take a left for Eaton Tower Park the ground is on the left about 300 yards with ample parking



The new pitch

From the South take the A12 to Chelmsford then the A130 on the Essex Regiment Way to Chatham Green Roundabout there take the third exit onto the A143 then meege onto the A120 for Stanstead Airport then after about three miles Take the B1417 exit towards B1256 for Felsted/Stebbing and at the roundabout take the third exit onto the B1417 then do a left and first right at the Palms continue to Great Barfield there at the Coop take the first right onto the B1057 and follow the signs for V1057 to Haverhill then take a left onto the A143 to the Cricket club there turn right into Manor Road and at the end take a left and first right and first left and the ground is 100 yards on the right.



ground is 100 yards on the left

Admission

£6 for Adults,

- £2 for concessions
- $\pounds 1$ for children or free if they come in with an Adult

Programmes

£1.50

Heacham

Ground – Station Road Park, 13 Station Road, Heacham PE31 7HF Telephone – Founded: 1907 Nickname: Magpies Capacity: 1,500 (100 Seated)



Driving to the Ground



From the south take the A10 to Hardwick roundabout and take the third exit and from the west take the A47 to Hardwick roundabout and take the second exit onto the A149 and go straight on through three roundabouts and then at the fourth take the first exit to stay on the A149.

Athe next roundabout go straight on and when you reach Heacham at the lights takea left into Lynn Road and go straight on at the Social club and the ground will be in front of you where there is a small car park.



Public Transport



Train to Kings Lynn Railway Station and walk over to the bus intechange and then take the Lynx 34 bus to the Fox and Hounds pub then walk up Station Road to Heacham Social Club and then turn left and walk up to the ground

Admission Price

£5 Adults £2 for OAP and Under 16

£2.00

Programmes

Holbeach United

Ground – Carters Park, Park Road, Holbeach PE12 7EE Telephone - 01406 424 761



Driving to the Ground



From the North take the A17 to Holbeach roundabout there take the third exit and follow the road to just before church cross there take a left and the ground is on the left just after the graveyard.

From the south take the A16 to just after Crowland there take a right into Hulls Row and then follow the B1166 and follow it left at the Pace petrol station to Holbeach cross there go straight on and take first right into Park Road and the ground is on the left just after the graveyard.

Public Transport



Train to Spalding Railway Station then walk over to the bus stop opposite the station and take the Stagecoach Norfolk Green 505 bus to West End Holbeach walk down to the Shanghai Gardens restaurant and take the second left down Park Road and the ground is on the left through the trees just beside the social club.

Admission Price

£5 Adults £2 for OAP and Under 16

Holland

Ground - The Rush Green Bowl Rush Green Road Clacton-on-Sea Essex CO16 7BQ Telephone – 07833 467395 Founded – 2006 Capacity: 3,000 (200 Seated) Team Nickname: The Seasiders



Driving to the Ground



From the North take the A12 till just outside Colchester there join the A120 from South use the A120 then take the slip road for the A133 go straight on at the first roundabout and the third exit at the next and at the St. Osyth roundabout take the third exit onto St. Osyth Road which becomes Little Clacton Road and at the bottom take the left exit onto St Johns Road and at the mini roundabout beside the fish shop take the second exit go straight on at the next two roundabouts at the lights at Close Lane crossroads take a right into Rush Green Road go straight on at the mini roundabout and the ground is on the right and there is ample parking.



Trains to **Clacton Railway Station** are at 34 minutes past the hour. Cross the Road walk down the Groves take the first right and then right again cross the road and take the first left into Merideth Road at the end then take a left and then right into St Osyth Road past Clacton citadel and across from the Bryns garage take either the **First in Essex 5 bus** to Coppins Green take a left into Rush Green Road and the ground is across the road a further eight minutes away.



For midweek games you have to get the train to **Thorpe-le-Soken Railway Station** walk over and take the **First Bus in Essex 3 bus** to Clacton, opposite Coppins Green on St. Osyth Road from there you turn left and the ground is 9 minutes down the right going home walk down to the railway station and take the train home.



Admission

- £5 for Adults,
- £2 for concessions
- $\pounds 1$ for children or free if they come in with an Adult

Programmes

£1.00

Huntingdon Town

Ground - Jubilee Park, Kings Ripton Road Huntingdon PE28 2NR Telephone – Founded: 1980 Capacity: 1,500 (100 Seated) Pitch Size: 106 x 74 yards Team Nickname: The hunters



Driving to the Ground



From the North take junction 14 from the A1 for the A1307 and at junction 23 take the slip road and first exit for Huntingdon onto the A141 and go straight on at the next two roundabouts and then at the lights take a left for Jubilee Park the ground is on the left after 200 yards

From the south take the A1 to junction 15 and take the sign for A141 Huntingdon then take the fourth exit at the Brampton Roundabout and then go on straight through three roundabouts till the lights take a left for Jubilee Park the ground is on the left after 200 yards



Public Transport



Train to Huntingdon Railway Station then walk up to George Street and then turn right and then take the first left it St John Street and opposite number 20 take the Stagecoach East 30 to Essex Road and then take the first right into to Stapley Road and when the road bends take the path on the left and cross the A141 at the lights and then walk straight on into Ripton Road and the ground is on the left after about 600 yards.

Admission Price

£5 Adults £2 for OAP and Under 16

Programmes

£2.00

Norwich CBS

Ground: Football Development Centre Clover Hill Road, Bowthorpe, NR5 9ED Telephone – 01603 704050 Ext. 2 Founded – 1888 (Norwich Union FC) Capacity: 2,000 (100 Seated) Team Nickname: CBS

Driving to the Ground



From the South take the A11 to just outside Norwich take the second exit at Travelodge and join the A47 Norwich By-pass for Swaffam then take the first exit and at the roundabout take the fourth exit and at the next roundabout take the second exit onto Dereham Road then third exit at the next roundabout then first left and then first left for parking at the FDC ground.



From the North take the A14 till it becomes the M11 then take the left lane and follow the signs for the A14 and at Junction 38 take the A11 Newmarket By-pass and join the A11 till to just outside Norwich take the second exit at Travelodge and join the A47 Norwich By-pass for Swaffam then take the first exit and at the roundabout take the fourth exit and at the next roundabout take the second exit onto Dereham Road then third exit at the next roundabout then first left for parking at the FDC ground.





Train to Norwich Railway Station then take the First Bus in Norfolk and Suffolk 5, 23, 24 24A busses to Beckland Road then take the path left then first right it's a five minute walk

Admission

£6 for Adults, £2 for concessions

£1 for children or free if they come in with an Adult

Programmes

£1.50

Swaffham Town

Ground - The Pavilion Shoemakers Lane Swaffham PE37 7NS Telephone: 01760 722700 Founded – 1892 Capacity: 2,000 (50 Seated) Team Nickname: The Pedlars



Driving to the Ground



From the South take the A11 to just outside Thetford then take the first exit onto the A134 for Kings Lynn and at the next roundabout at Mundford take the third exit onto the A1065 and go straight on at the next roundabout and continue into the Village and then take a left for the Water Gardens and at the end of the road take a right into Cley Road then take second left for the cricket ground and football ground the football ground is just past the cricket ground on the right with plenty of parking.

From the North take the A14 till it becomes the M11 then take the left lane and follow the signs for the A14 and at Junction 38 take the A11 Newmarket By-pass and join the A11till just outside Thetford then take the first exit onto the A134 for Kings Lynn and at the next roundabout at Mundford take the third exit onto the A1065 and go straight on at the next roundabout and continue into the Village and then take a left for the Water Gardens and at the end of the road take a right into Cley Road then take second left for the cricket ground and football ground the football ground is just past the cricket ground on the right with plenty of parking.



Train to **Kings Lynn Railway Station** then take the **First Bus in Suffolk & Norfolk 1 bus** to the Kings Arms on Market Place pass the Red Lion pub and cross the road and take first right at the roundabout and walk down and take the right fork into Shoemakers Lane the ground is on the right just off the Lane



Admission

- £5 for Adults,
- £2 for concessions
- £1 for children or free if they come in with an Adult

Programmes

£1.50

Whittlesey Athletic

Ground: Feldale Field, Drybread Road, Peterborough PE7 1XL Telephone – 01354 654321 Founded – 2014 Capacity: 2,000 (150 Seated) Team Nickname: Athletic

Driving to the Ground



Take the M1 (A1) from the south and north to Peterborough Services and from the North its second exit and from the south it's the fourth exit on to Felton Parkway and at junction 3a take the signs for A605 and at the roundabout take the fourth exit and first exit at the next roundabout.

At the next roundabout go straight on, the next second exit onto Toll Road then at Whittlesey cross roundabout take the first exit and then take the third on the right into Bassenhally Road the road soon becomes Drybread Road and at the end of the houses on the right takea right up the lane to the ground.





Take the train to Peterborough Railway Station walk to the bottom of station road then turn right and cross over the bridge and then turn right and walk down to the roundabout and then take a left and walk up to the bus station and take the Stagecoach East 38 bus to Roman close then continue up the road and take a right into Drybread Road and at the end of the house take a right and walk up the lane to the ground.

Admission

£5 for Adults,

£2 for concessions

 $\pounds 1$ for children or free if they come in with an Adult

Programmes

£1.50

Plus, Reserve sides of AFC Sudbury, Leiston and Needham Market



Division One South

Barkingside

Ground - Cricklefield Stadium off High Street 468 High Street Ilford IG1 1UE Telephone: 0208 514 8352 Nickname: The Blues Founded: 1898 Ground Capacity: 3,500 (200 Seated)

Ground Guide

The Cricklefield Stadium is a multi-use stadium which is home of both Ilford FC. There is an athletics track runs around the pitch and the stadium, which holds 3,500 people and consists of three fully terraced sides, one side housing a small covered terrace which is set just behind the dugouts.

The main stand is opposite which has a press box and directors seating accommodating 216 fully covered although views are poor due to the athletics track. Behind one goal is an open terrace. A tea bar is open on matchdays. With ample parking if using the High Road entrance to the ground. The ground boasts an elevated indoor viewing area from the excellent bar area.



Driving to the Ground





From the North take the M25 to Junction 28 then take the A12 towards London, or from the South take the M25 Junction 29 and take the A127 towards London. The A12 and A127 meet at Gallows Corner, where you should stay on the A12 towards London. At the Moby Dick junction of the A12, turn left into Whalebone Lane North (A1112) then continue at the next junction into Whalebone Lane South and continue past the McDonalds (on the right) then at the next junction turn right onto the High Street and continue this road to Seven Kings roundabout keep in the left hand lane with The entrance to the ground is some 400 yards past

the station with the Cauliflower pub (on the right hand side) being the point at which both coaches and those in cars or on foot should turn left into the car parks.



Public Transport & Walking

$\rightarrow 10 \text{ mins}$

Train to **Seven Kings Railway Station** For Green Lane Turnstiles walk out onto Seven Kings Road and turn left walk down to the crossroads turn right into Green Lane then walk on down past the ESSO Garage and till just before Denise Cafe there is a cap between the houses walk up the lane the ground is in front of you.

For High Street Turnstiles walk south east on High Street down to the Cauliflower pub the lane is directly opposite and know has a sign for the ground above it's the first road past Highbury Street walk down the lane past the the bowling club down the lane to the ground with the cemetery wall on your left if you gone to Clark Drive you missed it.

Admission

Adults £6 OAP's/Students £4 Under 16's £2

£2.00

Basildon Town

Programme

Ground - Rookery Hill Corringham Essex SS17 9LB Telephone: 01375 644166 Nickname: Town Founded – 1946 Ground Capacity: 4,200 (200 Seated)

Driving to the Ground



Take the M25 and take exit 30 off then at the roundabout take the First exit from the North or Third exit and head onto the A13 in direction of Southend. Exit the A13 at Stanford-le-hope toward Coryton and Stanford-le Hope, at the roundabout take the third exit onto A1014 for Coryton and Stanford-le Hope



Main Stand

Go straight over first roundabout and then through the traffic lights on the dual carriageway. The ground is visible on your lefthand side and the turning into Rookery Hill is just after on the left a few yards up Rookery Hill. Parking is on the roadside or verges down this road.



Public Transport and Walking



Train to Stanford le Hope Station walk across the crossing depends on what way you have come and walk up to the bus stop and take the First Essex 100 bus to the Social Club on the corner of Church Street and Crown Street then walk down past the Corringham Social Club and walk down 200 yards the ground is on the right.

Admission

Adults £6

Programme

£2.00



Ground - The Brockwell Stadium Park Lane Canvey Island SS8 7PX Telephone - 01268 682991 Founded – 1945 (Benfleet United FC) Capacity: 4,000 (500 Seated) Team Nickname: The Fleet



Driving to the Ground



Take the M25 to junction 29 then at the roundabout and take the first exit onto the A127 then take the A176 exit and take the first exit at the roundabout and go straight on at the next two and at the third take the first exit onto the A1321.

Then at the second roundabout take the third exit onto the A132 then at the next take the second exit onto the A13 then at the end keep in the left lane which will take you onto the A130 (Canvey Way). At the next roundabout take the second exit onto the B1014 and go through two roundabouts. You will enter the one way system where you need to keep left. You will eventually pass the Transport Museum on your right and just after it turn right at the mini roundabout into Park Lane for the ground and there is plenty of free parking around the ground.



Take the M25 to junction 30 and at the roundabout take the third exit and take A13 towards Southend, follow this road until you reach the end then follow the above directions.



Train to **Benfleet Railway Station** the **First in Essex 22 or 27 buses** to be dropped directly outside Park Lane from there its turn right and walk up the lane and at the top cross the car park to the ground. Alternatively, you can use the **First in Essex 21 or 21A** to be dropped by the sea wall. From here, continue walking in the direction you travelled across some playing fields, and you will see the ground on your left.

Admission

- £5 for Adults,
- £3 for concessions
- $\pounds 1$ for children or free if they come in with an Adult

Programmes

£1.50

Burnham Ramblers

Ground - Leslie Field Stadium, off Springfield Road, Burnham-on-Crouch, CM0 8TE Telephone: 01621784383 Nickname: The Ramblers Founded: 1900 Ground Capacity: 2,200 (200 Seated)



The Clubhouse

Driving to the Ground



Leave the M25 at junction 28 and at the roundabout take the first exit from the North and third exit from the South and take the A12 until you reach the turn off for Maldon at Junction 17 then at the roundabout take the fourth exit and carry on to the A130 and take the Battlesbridge turn of and then at the next roundabout where you take the first exit then at the next take the fourth roundabout on the A132.

Just before you get to Burnham on Crouch there is a garage on the left-hand side with Springfield Road about quarter of a mile past the garage on the right, then turn right into Springfield Road, then take the second turning on the right and then first right and drive through the gates of the ground.

For the car drivers don't use the postcode it would take you to the local yacht club so put Springfield road on the sat nav.



Public Transport & Walking

Train to **Burnham on Crouch Railway Station** then walk 15 minutes from the railway station, so you walk down the station approach road turn left and walk up Church Road then first left into Maldon Road then third left into Springfield Road and the ground is at the top of the lane.

Admission

Adults £6 Children and O.A.P £3

Cannons Wood

Ground - Barrows Farm Stadium Elizabeth Way Harlow CM19 5BE Telephone: 01279 443196 Nickname: DT Founded: 2019 Capacity: 3,500 (500 Seated)

Driving to the Ground



From the M11 exit at junction 7 take the fourth exit or the second exit from the South at the roundabout and head for Harlow and follow the road north. At the second roundabout take a left into Second Way, sign posted town centre and leisure centre.

Go over a couple of roundabouts until you get to the Water Centre roundabout. Take the first exit here and then at the next roundabout the second exit. Finally, take the third exit into

Elizabeth Way at the next one and at the end of this road take the second exit at the roundabout and immediately left into the car park for the ground. Parking is free at the ground.



Public Transport & Walking



Train to Harlow Town Railway Station then walk out of the main hall at the station and walk up the lane to the roundabout take a slight right then walk straight on down Elizabeth Way then it's a mile to the ground which is on the righthand side just before the roundabout.



Admission

Adults £10 OAP's/Students £4 Under 16's £4

Programme

£2.00

Coggeshall United


Ground - The Crops, West Street, Coggeshall, C06 1NT Telephone: 01376 562843 Founded – 2017 Capacity: 2,000 (200 Seated) Team Nickname: United or Weavers

Driving to the Ground



From the North and South take the M11 to Junction 8 then take the at the roundabout second exit from the south and first exit from the North on the A120 at the Priory Road Roundabout take the third exit onto the A120 and keep on the road till Coggeshall there take a right and the ground is on the right after 100 yards with ample parking







Train to **Marks Tey Railway Station** then walk down Station by turning right at the end of the Station Approach then at the roundabout turn left and at the lights cross the road to the **First in Essex 70 bus** going to Chelmsford Town Centre and get off at the Nursery on West Street then walk a few yards and cross the road walk down the lane to the ground

Admission

£5 for Adults,

£3 for concessions

 $\pounds 1$ for children or free if they come in with an Adult

Enfield Borough

Ground - The Harry Abrahams Stadium Summers Lane Finchley London N12 OPD Telephone: 020 8446 2217 Nickname: The Borough Founded: 2016 Capacity: 2,500 (250 Seated)



Sam STQB

Driving to the Ground



The simplest way to get to the ground is to get on to the A406 North Circular Road. If coming from the East (via the M25 anti-clockwise and then A10 or M11) take the A1000 turn off. At the end of the slip road turn left at the lights you should go straight over the next set of lights. Then after 100 yards pass through another set of lights, then at the next set of lights turn right into Summers Lane with The Abrahams Stadium is a few hundred metres down on the righthand side.

Please be aware NOT to park in the Rugby Club next door, as they will close their gates and lock you in. There are plenty of nearby streets, although please note not to park on the kerbs and also some surrounding roads have double yellow lines.



The nearest Underground station is West Finchley Underground Station Northern Line (High Barnet branch) and the station is a 10 to 15 minutes' walk away from the Ground. Walk out on to Essex Parade entrance then walk down on to the high Road turn left cross over the road and turn right into Grenville Road walk down to the end of the road and at the lights walk straight across the ground is on the right after 100 yards.



Alternatively go to Finchley Central Underground Walk to Nether Street and Finchley Central Stop K then take the London 382 Bus to Woodgrange Avenue walk straight across the ground is on the right 10 yards.



Sam TSQB

Admission

Adults £10 OAP's/Students £6 Under 16's £3 Under 12 Free

Programme

£2.00

Frenford

Ground - Jack Carter Centre, 161 The Drive, Ilford IG1 3PS Telephone: Founded – 1928 (Frenford Senior FC) Capacity: 2,000 (100 Seated) Team Nickname: Senior



Frenford FC

Driving to the Ground



Take the M11 to Junction 4 and merge onto the North Circular Road to the A12 where you use the two left lanes and at Redbridge roundabout take the second exit and take the second right at the church lights into the Drive and the ground is 300 yards on the left where there is ample parking.



Public Transport & Walking

<u>∲</u> ⊕

Take London Underground Central Line to **Redbridge Underground Station** come out of the main entrance on to Eastern Drive turn left and take the second road on the left into The Drive the ground is 300 yards down on the left.

Admission

£5 for Adults,

£3 for concessions

£1 for children or free if they come in with an Adult

Hackney Wick

Ground – Spicer McColl Stadium, Spa Road, Witham, CM8 1UN Telephone: 07960 384338 Founded – 1995 (Bari FC merged in 2017 with Hackney Wick FC) Capacity: 2,000 (400 Seated) Team Nickname: HW

Driving to the Ground



Take the M11 to junction 8, take the A120 exit to Stansted Airport/ Colchester/ Bishop Stortford then at the roundabout take the first exit onto the A120 (Signposted Colchester) then at the next roundabout take the third exit continue for the next 17 miles at the Mulberry Tree roundabout take the fourth exit and second exit at the next roundabout into Braintree Road (B1018) continue down this road till Morrisons and take the third exit at the roundabout into Chipping Hill Lane and then at the mini roundabout take a right or second exit follow it to the end then take the first exit at the roundabout into Spa Road and just before the railway bridge take a right down to the ground



Football grounds groundhopping



Take the M25 to junction 28 and take the A12 to Colchester and come of the A12 at Junction 21 and take the exit for the B1389 (Signposted Witham) and follow signs for Town Centre. When you reach traffic lights after just over a mile take a left into Spinks Lane. Follow to end and take a right into Highfields Road. Pass under Railway Bridge at then take a left opposite entrance to Wetto for the ground. There is plenty of parking at the ground.



GH

Public Transport & Walking



\rightarrow 20 mins

Train to Witham Railway Station and 20 minutes' walk to the ground. Walk out on to Albert Road and turns left and walk straight on then take a left into Collingwood Road and follow it down then take a right into Guithavon Road follow into the end and turn right into High Road this becomes Spa Road and the ground is on the right down Cuppars Lane.

Admission

Adults £6 Concessions and Children £3

Programme

£1.00

May & Baker

Ground: Mill Field, Mill Road Aveley, South Ockendon RM15 4SR Telephone – 020 8595 7324 Founded – 2004 Capacity: 1,200 (250 Seated) Team Nickname: M & B

Driving to the Ground



From M25, Northbound (anti-clockwise) then exit at Junction 31 (A1306, first junction from Dartford Tunnel). At the roundabout follow the directions for the Aveley turn off and head up Ship Lane. At the mini-roundabout High Street turn left. At the next mini-roundabout turn right into Mill Road. The entrance to the ground is 600 yards on the right (after St. Michael's Close).

From M25, Southbound (clockwise) Exit at Junction 30 and turn right (A13 London). At the next junction (A1306) follow signs to Rainham / Wennington. Then turn immediately right into Sandy Lane (B1335) to Aveley. At next roundabout turn right into Mill Road, the entrance to the ground is 300 yards on the left (after St. Paul's Close). There is a car park at the ground although it's not very big. There is plenty of room in the surrounding roads though.





Train to Rainham Railway Station then take Stagecoach London 372 bus towards Lakeside (Thurrock), Bus Station get off Aveley, Hanford Road (on Mill Road) and it's a five minute walk to the ground which is just of Mill Road up a lane.

Admission

- £5 for Adults,
- £2 for concessions
- $\pounds 1$ for children or free if they come in with an Adult

Programmes

£1.50

Newbury Forest

Ground - Oakside Stadium Station Road Barkingside IG6 1NB Telephone - 020 8550 3611 Nickname: Forest Founded: 2003 Ground Capacity: 3,000 (250 Seated)



Driving to the Ground



From the M25 join the M11 at Junction 26 then follow the M11 to junction 4, take the A406 (S) exit to North Circular/ A12/ A13 the A406 North Circular and exit at the Redbridge roundabout. Follow A12 away from London into Eastern Avenue until you reach the Gants Hill roundabout. Take the second exit into Cranbrook Road for around a mile and a half and just after the cricket ground on your left take a right into Tanners Lane.

Follow this road past Sainsbury's and you will see the sign for the Football Club follow the road past Barkingside Underground station take the left fork go up the hill and the entrance to ground is on other side of the bridge which is a sharp right



Take the train to **Barkingside Underground Station** on the Central Line and then walk up the path from underground station at the end of the Cul-De-Sac turn right into Station Road walk over the bridge and right down the lane it's only a 3 minute walk.



Admission

Adults £6 Concessions £3 Children under 12 Free

Programme

£2.00

Northwest London

Ground –The Brickfield, Brickfield Lane, Arkley EN5 3LD Telephone: 07905 446331 Nickname: The Gorrilla Founded: 2014 Ground Capacity: 2,000 (100 Seated)



Driving to the Ground



Take the A1/M1 to Stirling corner roundabout then take the first exit for New Barnet and at the Gate Guest house on the right take a left into the Brickfields the take a left the ground is on the left.

Public Transport

≹ \$

Train to **New Barnet Railway Station** then walk over to Stop Q and take the **Transport for London 107 bus** to Brickfield Lane its and two minutes' walk to the ground.



Admission Price

Adults £6 OAP's/Students £3 Under 16's £1

Programme

£1.00

Park View

Ground – New River Stadium, White Hart Lane Wood Green London N17 9DU Telephone - 01375 843093 Founded – 1991 Capacity: 4,000 (150 Seated) Team Nickname: Down



Driving to the Ground



Take the A1 to Stirling corner there take the second exit at the roundabout onto Barnet Way and follow the A1 to Twin Peaks and there take a slight left onto Watford Way (A1) at Mill Hill Circus take the second exit to stay on the A1 and then join the North Way A406 and at Southgate cross take a right for Wood green A109 and at Bounds Road Old fire station take a left into Nightingale Road and at the end of the road beside the police station take a right into High Road and take it to the Grand Palace and turn left into White Hart Lane the ground is on the left after about 500 yards there is plenty of parking.

Public Transport & Walking





Train to **Wood Green Underground Station (Piccadilly Line)** turn right and walk up the High Street and take the second right into Ewart Grove and at the end take a right into White Hart Lane and the ground is on the left

Admission Price

£5 Adults £2 for OAP and Under 16

Sporting Bengal United

Ground – Mile End Stadium Rhodeswell Road London E14 7TZ **Telephone:** 020 8980 1885

Nickname: The Tons Founded: 1996 Ground Capacity: 2,000 (200 Seated)

Driving to the Ground



Take the M11 and then merge onto the North Circular Road and then at Redbridge take the slip road and at the roundabout then take the fifth exit then continue to Tesco at Bromley le Bow and after crossing the railway take a left into Twelvetrees Road then first left at Bow School then at the end take a right into Devas Road and go straight on at the mini roundabout and straight on at the next roundabout and the ground is on the right



Train to Limehouse Railway Station then London Buses 309, 277, D6, D7and at Mile End Underground Station then take the London Buses 339, 323, 25, 205, and 425 and they drop you outside the ground.





Walking from **Limehouse Railway Station** go out onto Commercial Road and turn right walk to bridge and take a left into Lowells Street walk till the end then turn right in Salmon Road follow the road round and then take a left into Turner Road and walk through under the railway bridge and take the path past the stake across the park to the Mile End Stadium.

Admission

Adults £6

Concessions and Children £3

£1.00

Programme



Ground – Recreation Ground Station Road Stanstead Abbotts SG12 8EH Telephone - 01920 870 473 Nickname: The Bury Founded: 1894 (Stanstead Abbotts FC) Ground Capacity: 1,000 (70 Seated)



Driving to the Ground



Take the A10 Cambridge Road, exit turnoff for Harlow/Chelmsford, second exit from the south and first exit at the roundabout onto A414 to Harlow. Then 400 yards take the third exit off roundabout onto B181 Station Road to Stanstead Abbotts with the ground is a ¼ mile on right with a small lane leads you to the cricket ground where you park then walk over to the football ground.

Public Transport



Train to **St Margaret's (Herts.) Railway Station** then turn right walk down Station Road over the bridge then first left into the cricket ground/Tennis Courts the football pitch is at the end of the lane.

Admission Price

Adults £6 OAP's/Students £3 Under 16's £1



Ground – Stanway School fields, Winstree Road Stanway Colchester CO3 0QA Telephone: Nickname: The Winged Ones Founded: 2019 Ground Capacity: 1,000 (100 Seated)



Driving to the Ground

From the south take the A12 to junction 26 and take the third exit from the east take the first exit at the roundabout then straight on at the next roundabout and then at the mini roundabout take the second exit into Villa Road then first left into Chapel Road and then continue into Wintreees Road and the park at the school on the left and the ground is in front of you



Public Transport

Train to Colchester Railway Station then walk out on to the main road and turn left cross the road and go past the roundabout and from Stop b take the First in Essex S2 bus to the school and the ground is on the left of the main school

Admission Price

Adults £6 OAP's/Students £3 Under 16's £1

Programme

Tower Hamlets

Ground – Phoenix Sports Ground Mayplace Road East, Bexleyheath, DA7 6JT Telephone: 01322 526159 Nickname: The Winged Ones Founded: 2019 Ground Capacity: 2,000 (200 Seated)

Driving to the Ground



From the North and the South take the M25 and from North take the left slip road for the Bluewater Shopping Centre Swanscombe A282 and at the first roundabout take the first exit then second at the next from the South take the first exit at the roundabout onto the A206.

Go straight on at the next two roundabouts and at the third roundabout take the second exit then go straight on at the next two roundabouts and at the third roundabout take the second exit into Perry Road and at Bakers Field (Croydon sports Centre) take a right into Mayplace Road East and go straight on at the roundabout and the ground is on the right after 50 yards.



Groundhoppers

Public Transport & Walking



Train to Barnehurst Railway Station walk down the station approach and at the main road walk straight on at Northall Road and walk down Beverley Road take a slight right at the bend and

walk into Westfield Road at the bottom turn right into Manor Road at the bottom turn left into Mayplace Road the Sports ground is on the left walk up the lane to the ground

Admission

Adults £8 OAP's/Students £4 Under 16's £2 Under 12 Free

Programme

£2.00

Wivenhoe Town

Ground - Broad Lane Sports Ground Elmstead Road Wivenhoe CO7 7HA Telephone – 07565364019 Founded – 1925 (Wivenhoe Rangers FC) Capacity: 3,000 (200 Seated) Team Nickname: The Dragons



Driving to the Ground



From the South and North take the M11 to Stanstead Airport then keep in the left hand two lanes and join the A120 and follow the signs for the A120 through a number of roundabouts then at Mark Tey join the A12 then after a few miles take the sign for Colchester A133 then at the roundabout take the second exit onto the A133 and continue on the A133 through ten roundabouts and take the first right after University of Essex Campus onto Elmstead Road and continue on at the crossroads and take a left for the ground and parking area.



Train to **Colchester Railway Station** take the **First Essex 62 Bus** to the Flag Pub in Wivenhoe then back track a few yards and take the right junction and walk up the road at the end on your right is the ground.



Admission

- £7 for Adults,
- £3 for concessions
- $\pounds 1$ for children or free if they come in with an Adult

Programme

£1.50

Wormley Rovers

Ground - Wormley Sports Club, Church Lane, Wormley, EN10 7QF Telephone - 01992 460650 Founded – 2004 Capacity: 1,000 (60 Seated) Team Nickname: The Bec

Driving to the Ground



From the A10 take A1170, turn off for Broxbourne and Turnford and then turn left at the New River Arms, then left again into Church Lane. Ground 1/4 mile on the right.



Public Transport



Train to **Theobalds Grove Railway Station** then take the **Arriva in the Herts and Essex 310 bus** from Stop B and get off at the Queens Head in Wormley and have a nice pint and friendly atmosphere before going to the ground which is first then left into Church Lane and the ground is on the left after 16 minutes or about a mile.



Admission

£6 for Adults,

£3 for concessions

 $\pounds 1$ for children or free if they come in with an Adult

Programme

£1.50